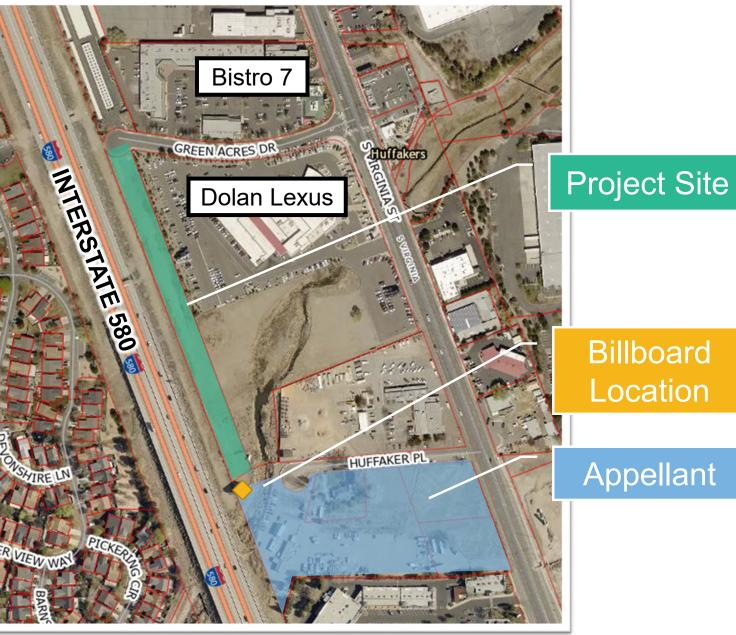
## LDC23-00035 (Green Acres Storage CUP & AEC) Appeal Reno City Council

April 12, 2023

\* CITYOF RENO



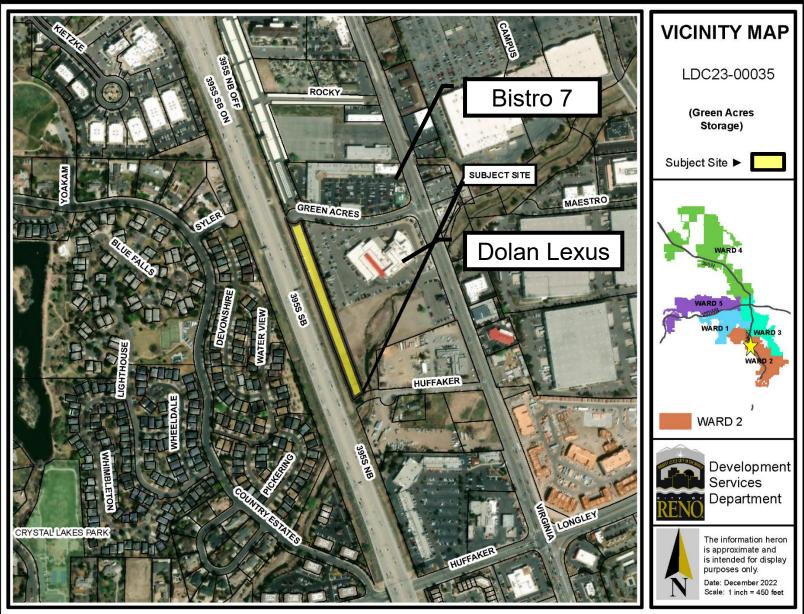
## **Project Information**

- Site Size: ± 1.85 acre site
- Self-storage facility with 310-units

#### • Request:

Conditional use permit for mini-warehouse and alternative equivalent compliance for landscaping and wall articulation features



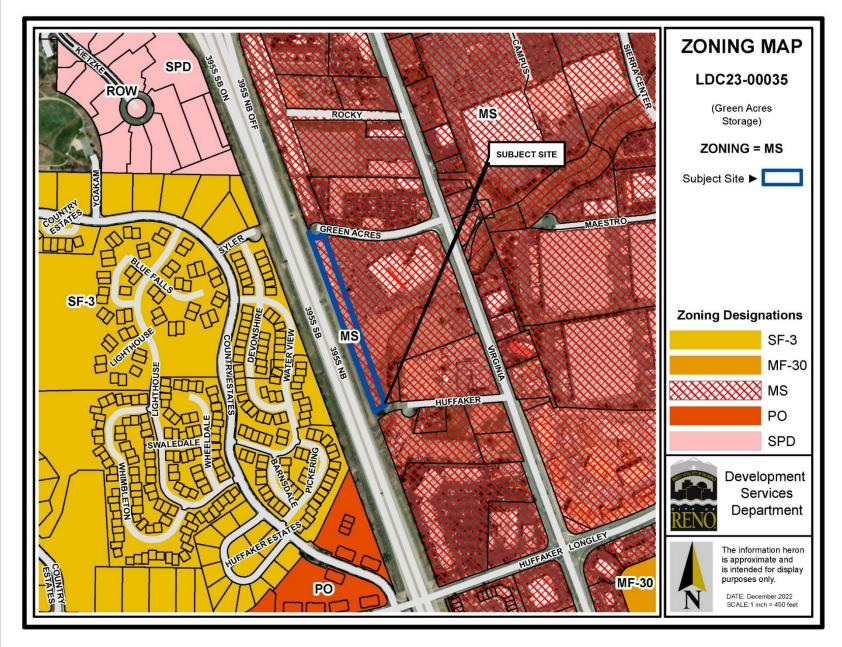


# •

#### **Key Issues**

- Compatibility
- Site design
- Flood mitigation





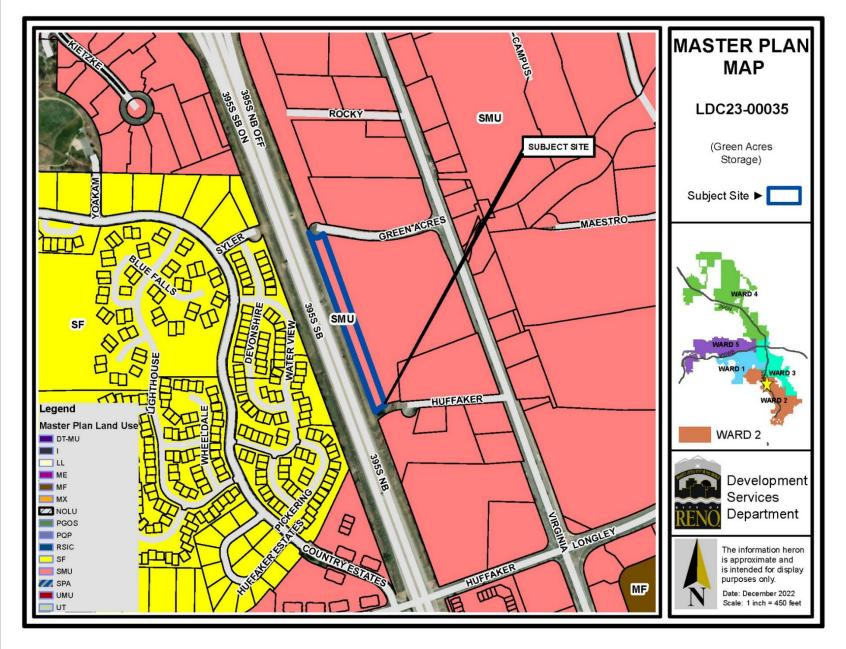
# **Zoning District**

- Mixed-Use Suburban (MS)
- Self-storage allowed with conditional use permit

# **Standards**

- 20% landscape requirement
- Five design features on buildings facing Green Acres Drive





#### **Master Plan Land Use**

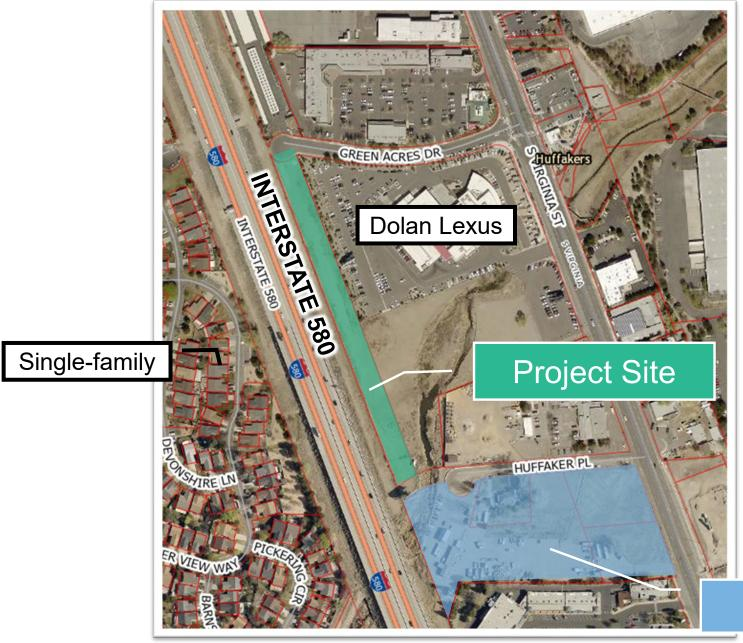
- Suburban Mixed-Use (SMU)
  - 1.2C: Existing Businesses

2.2B: Underutilized Properties

C-UC.1: Overall Mix

C-UC.20: Street-level Interest





# <u>Compatibility with</u> <u>Surrounding Uses</u>

- Self-storage supports higher density residential
- Mix of commercial uses in area
- Project separated by freeway from residential

Appellant

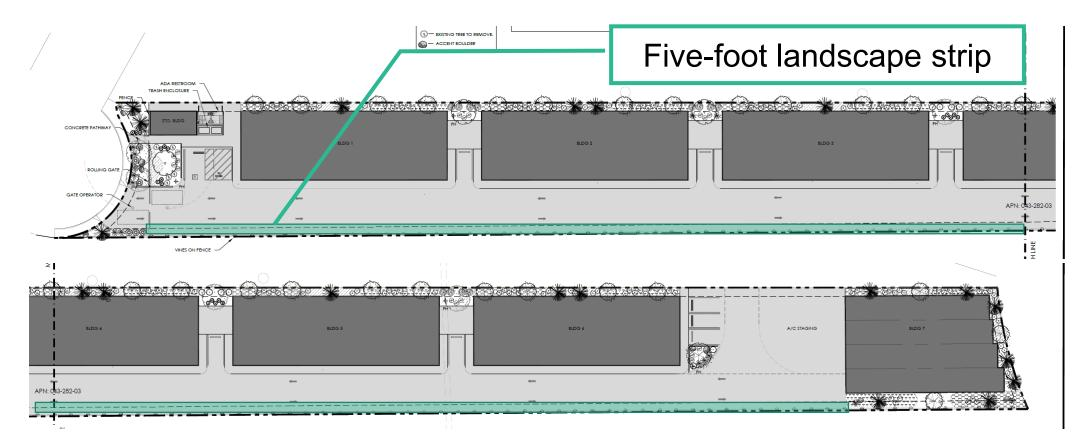


## **Existing Development**



Landscape strip along freeway to be consistent with existing selfstorage facility.





#### **Overall Site Design**

 Screening provided from freeway and nearby housing

- Minimum of 54 trees required
- Five-foot landscape strip with dense evergreen trees and living landscape fence required along freeway frontage

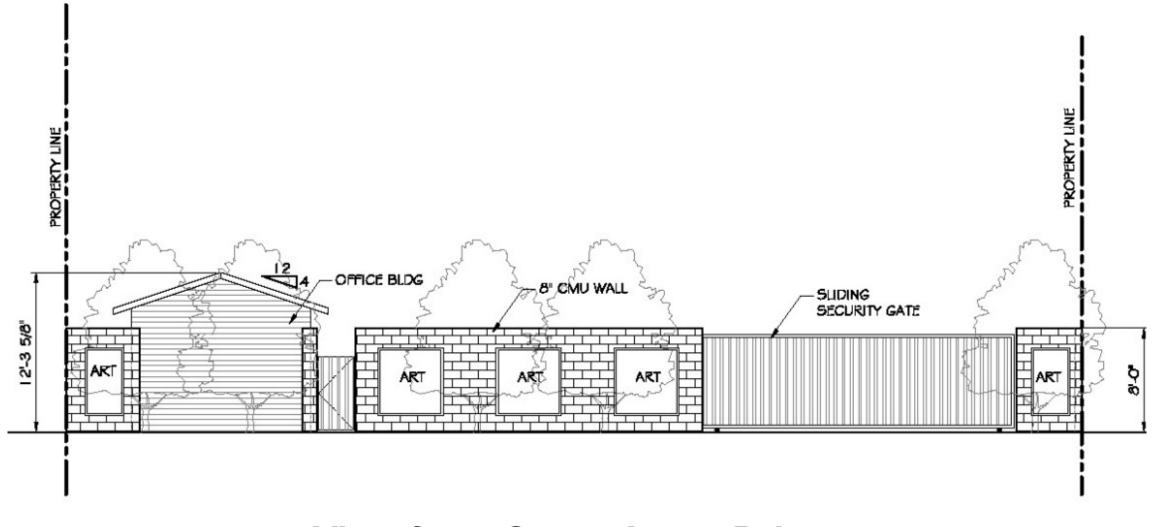






#### **Examples of Living Landscape Fence**



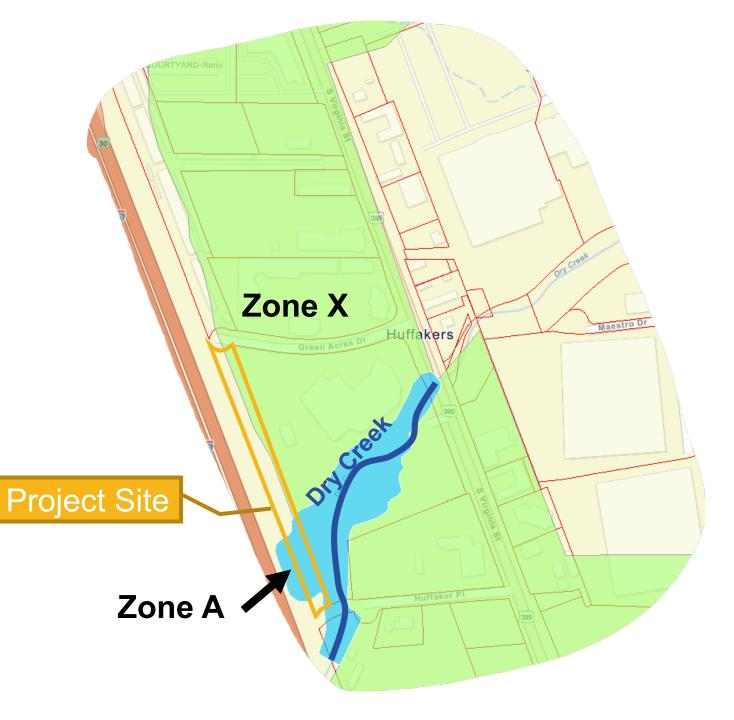


#### **View from Green Acres Drive**



# Dry Creek Flood Zone A

Applicant required to demonstrate no adverse impacts to surrounding properties.





#### **Appeal Filed (Harvey Trust)**

Contends that the decision for approval did not consider a number of factors:

- 1. Portion of property is landlocked
- 2. Impacts on existing water well
- 3. Floodplain concerns
- 4. Dispute of property lines and easements
- 5. Concerns that existing billboard will not be visible from freeway



# Planning Commission hearing (February 15, 2023)

- Flood zone concerns
- Private easement concerns
- Appellant's representative gave their concerns at the hearing; no other public comment.

Planning Commission Vote: Motion for Approval: Unanimous



# **Conditional Use Permit Recommended Findings**

Recommended Findings	Analysis	Staff Review
Consistent with RMC and development standards	<ul> <li>Generally met or otherwise justified through AEC</li> </ul>	✓ Yes
Land use is compatible with surrounding development	<ul> <li>Adds to mix of uses; supports residential</li> </ul>	✓ Yes
Public services and utilities are available	<ul> <li>Low activity generating use; utilities available</li> </ul>	✓ Yes
Physical land characteristics	<ul> <li>Flood hazard areas to be mitigated</li> </ul>	✓ Yes
Not detrimental to public health, safety, or welfare	<ul> <li>No anticipated impacts with conditions</li> </ul>	✓ Yes



#### **Alternative Equivalent Compliance Recommended Findings**

Recommended Findings	Analysis	Staff Review
Achieves intent of the standard	<ul> <li>Requirements substantially met</li> </ul>	✓ Yes
Meets or exceeds goals and policies of code	<ul> <li>Meets or exceeds landscaping and screening policies</li> </ul>	✓ Yes
Results in a benefit to the community	<ul> <li>Provides additional screening otherwise not required</li> </ul>	✓ Yes
No greater impacts on neighboring properties	<ul> <li>No anticipated impacts</li> </ul>	✓ Yes
Not detrimental to public health, safety, or welfare	<ul> <li>No anticipated impacts with conditions</li> </ul>	✓ Yes



Based upon compliance with the applicable findings, Planning Commission **unanimously** approved the conditional use permit and alternative equivalent compliance, subject to conditions listed in the staff report.

Staff recommends Council review the letter of appeal and Planning Commission action and affirm the Planning Commission's decision.

